Tonight's Agenda

Open House - 7:00-7:15pm

- Visit educators & organizations:
 - CTrides, Watch For Me: Pedestrian Safety, HARTransit, NM River Trail Association
- Take our Survey

Presentation - 7:15-7:45pm

Learn about Complete Streets

Visioning Workshop - 7:45-8:30pm

- Share your values and vision for New Milford
- Identify possible challenges

Wrap up - 8:30 - 8:45 pm







May 01, 2018





Tonight's Agenda

✓ Open House - 7:00-7:15pm

Presentation - 7:15-7:45pm

- Learn about Complete Streets
- Have you taken our survey?

Visioning Workshop - 7:45-8:30pm

- Share your values and vision for New Milford
- Identify possible barriers

Wrap up - 8:30 - 8:45 pm



Broad Brush Strokes

What we'll cover

- Introduction to Complete Streets
- Why Complete Streets may be a good fit for your community
- Gather specific information to help shape the Master Plan

What we're not covering tonight

- How to finance projects
- Specific design standards or details
- Specific routes

We're coming back!

Another public outreach event. You're input is needed!



Complete Streets Master Plan

Who is involved?

- Town of New Milford, with the assistance of AECOM
- Partner organizations and community stakeholders
- Started as a Sidewalk Master Plan



What is a Complete Street Master Plan?

- A roadmap of improvement opportunities that are:
 - Easy to implement
 - Low cost with a high impact
 - Increases safety & accessibility through planning, design, maintenance and construction standards & recommendations
 - Assists Town Administrators in applying for grant money



Complete Streets Master Plan

How does a Complete Streets Master Plan assist the community?

- Input from residents and businesses
- Collaboration with key partner organizations and community stakeholders
- Integrates community goals and vision
- Allows for town administrators to apply for grant money
- Can leverage future public/private partnerships

When is this happening?

 Starts today (May 1st) with YOU! And will continue through the Summer of 2018



What are Complete Streets?

"Complete Streets are a vital part of livable, attractive communities and are designed and operated to enable safe access for all users, including pedestrians, bicyclists, motorists and transit riders of all ages and abilities." (Smart Growth America)





Complete Streets Promote

Health



Access







Safety

Economics



Complete Streets for Rural Communities

There are Common Challenges

Agricultural Uses



Public Lands



Auto Oriented Roadways



Lack of Transportation Options



Complete Streets for Rural Communities

There are Common Challenges


Constrained Terrain



Highway as a Main Street



Safety



Climate & Maintenance



Complete Streets Approach

Proactive & Resourceful

 Look for opportunities to make improvements through maintenance, community projects, and development

Strategic Improvements

 Focus on relatively low cost, easy to implement, and high impact projects

No "One-Size-Fits-All" Solution

- Responds to community context
- Make travel safer and active in small and rural communities

Top: South Berwick, ME Bottom: Derry, NH Photo credit: Tony Cherolis, Transport Hartford Academy Coordinator, 2018







Complete Streets for Rural Communities



Raised crosswalks
Shorter pedestrian crossing distances
Enhanced pedestrian crossing
Pedestrian island of refuge
ADA Tactile warning strips



Complete Streets for Rural Communities



860.210.2030

June 22nd at the JPCC

Bikes are cleaned and repaired by New Milford **Bike Express and Youth** Agency volunteers

Drop off between 8:00am and 6:00pm

jason@youthagency.org



2 Pickett District Rd

- Designated US Bike Route 7
- River Trail is a designated state greenway
- Teaching bike safety skills in your public school system
- Working with community stakeholders
- Conducted a Road Safety Audit







Community Connectivity Program New Milford Road Safety Audit

New Milford Road Safety Audit (RSA) Route 7 – Danbury Road

What is an RSA?

An innovative tool/process from the Federal Highway Administration that identifies:

- Safety issues
- Counter-measures

To help improve safety by a "Boots on ground" approach

To help reduce crashes between vehicles and pedestrians/bicycles

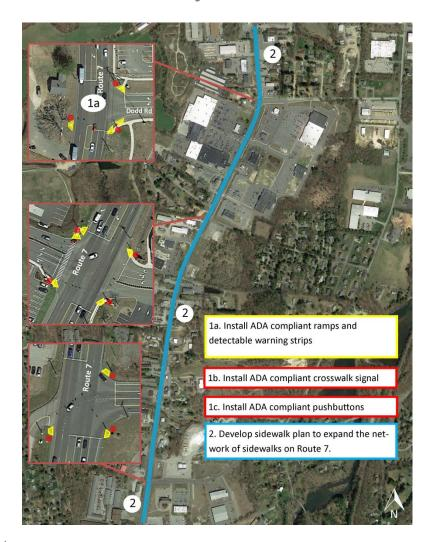
Focus on locations that have nonmotorized safety challenges





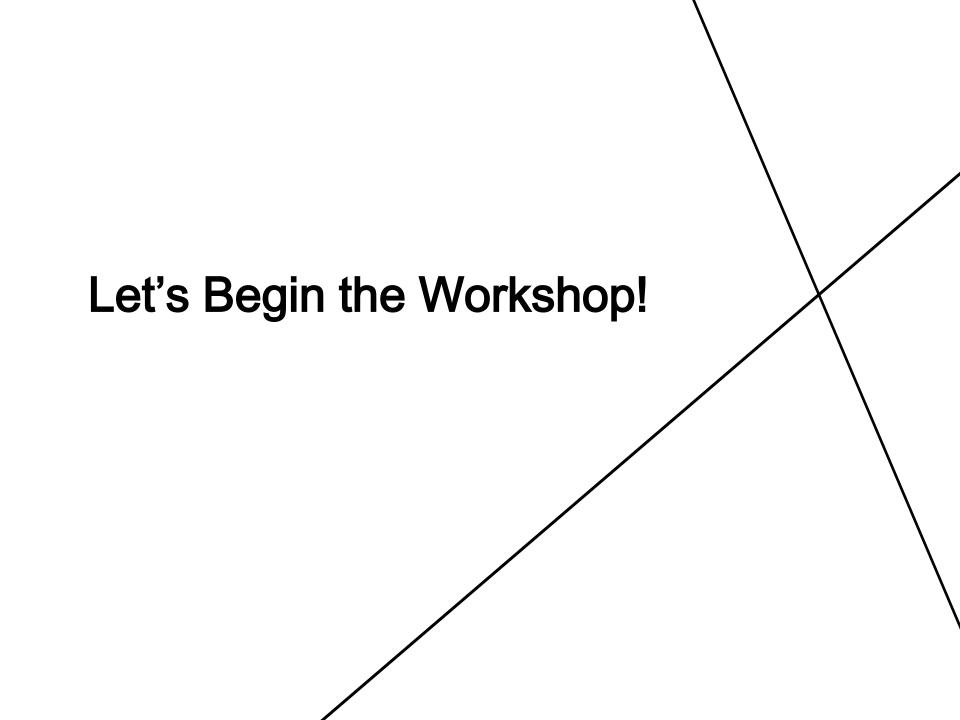


New Milford Road Safety Audit (RSA) Route 7 – Danbury Road Recommendations









Tonight's Agenda

- **✓ Open House** 7:00-7:15pm
- ✓ Presentation 7:15-7:45pm

Visioning Workshop - 7:45-8:30pm

- Share your values and vision for New Milford
- Identify possible barriers

Wrap up - 8:30 - 8:45 pm



Community Values Exercise

Hands-on activities to get involved and shape the plan

- May come up with multiple answers
- Must describe in one word

Present NM Streets = 3 min.

What one word best describes New Milford Streets as they are in the present?

Future NM Streets = 3 min.

What would you like to see New Milford streets have in the future?





Origin & Destination Mapping Exercise

Hands-on activities to get involved and shape the plan.

12 minutes with each of the three (3) different map sets; Pedestrian, Bicycle, Transit/Auto Networks

*

Origin Locations

Place a star shaped sticker in/around the location where you live

Destination Locations

- Green stickers = Where do you most frequent?
 (Places you may not necessarily like to go but have to, e.g. work, school, bank, doctor, recycling center, transfer station, gas station, supermarket)
- Red stickers = Where are the common barriers?
- Yellow stickers = Where/what are your favorite places to go?
- Blue stickers = Where/what are areas for improvement?



Wrap Up & Comments

Thank You.

Stephen F. Mitchell, PE

Stephen.Mitchell@aecom.com 1-860-990-6755

Stephen A. Gazillo, AICP

Stephen.Mitchell@aecom.com 1-860-990-6755

Andrea A. Drabicki

Andrea.Drabicki@aecom.com 1-860 990-6822

Kevin M. Tedesco

Kevin.Tedesco@aecom.com 1-860 990-6739

